# WATER RESOURCES



# BBC

This factsheet was written for teachers and a general audience. A factsheet for primary school students aged 9-11 is also available on the website:

www.geolsoc.org.uk/factsheets




Fresh water is needed for every part of our lives, from drinking water to farming and industry. Access to clean water is becoming increasingly difficult for millions around the world. With a growing population and changing climate, new discoveries and responsible management of water resources is more important than ever.

#### Where is water found on Earth?

Although much of the world's surface is covered with water, only 3% of Earth's water is fresh water, and only about a third of this is liquid. Some of this is surface water in rivers and lakes. However most is groundwater, or water which filters down into the ground after rainfall and is held in cracks and pore spaces within underground rocks below the water table.

For one in three people, groundwater is the only source of water. Groundwater can be extracted using wells or boreholes, and in places flows out naturally at the surface as springs.

The diagram below shows the distribution of Earth's water resources.



The distribution of Earth's water resources. Percentages are rounded so may not add up to 100. (Adapted from diagram © USGS / Wikimedia Commons)







Akosombo dam, Ghana (© ZSM, Wikimedia Commons)

#### How do we use water?

Humans use the Earth's freshwater for three main purposes:

70% Agriculture 22% **Industrial processes** (including energy production) 8% **Domestic purposes** (including sanitation)

These proportions vary dramatically in different parts of the world. For example, in North America and Europe, about 50% of all freshwater is used for industrial processes. In Asia 85% of all water resources are used in agriculture.

# **DID YOU KNOW?**

- About 9% of the global population, or 650 million people, lack access to safe drinking water, mainly due to poverty.
- One approach that some water-stressed countries have invested in is removing the salt from seawater (desalination), for example in desert areas like the Middle East. Even the United Kingdom has a desalination plant; the Beckton plant in East London can produce 150 million litres of fresh water a day in times of severe drought.

# WATER RESOURCES



Geological Society



www.geolsoc.org.uk/factsheets

#### Exploring for groundwater

Hydrogeologists can find groundwater in all sorts of areas, including beneath deserts. Rocks containing groundwater which can be extracted are known as aquifers. Some rocks make better aguifers than others, and finding them isn't as simple as just digging a well. A range of methods are used to understand and predict groundwater.



Drilling a groundwater borehole in Ethiopia (© UNICEF Ethiopia 2016 / Ayene / Flickr)

#### **Exploration methods**

Interpretation of satellite/ aerial photographs & maps	Hydrogeologists study aerial photos together with maps of rivers, land height and geology. These are used to identify potential aquifer rocks which could store groundwater, areas where rainwater flows into an aquifer ( <b>catchment areas</b> ), and geological features such as faults and folds that could influence aquifer quality.
Borehole drilling	The only way to test if the groundwater can be exploited is to drill boreholes and try to pump water out (pumping tests). These provide direct data about the aquifer, such as information on rock pore spaces and fractures, and whether these are connected to allow water to flow. Samples can also be taken to test groundwater quality.
Groundwater modelling	Once they already have some information about the groundwater in an area, hydrogeologists build complex computer models to simulate how it might behave. This helps predict the best borehole locations, how much water can be used and if there is a risk of pollution.

#### Groundwater recharge and fossil groundwater

Groundwater levels change over time. To make sure the groundwater doesn't dry up, hydrogeologists use information on the regional climate, water cycle and geology to estimate how quickly the aquifer fills up with water after rain, (the recharge rate). Recharge can take anything from days to many years. In some areas the groundwater was recharged thousands of years ago, when the climate was wetter. Known as **fossil groundwater**, once that groundwater is used up, it will not be replenished. In these areas groundwater is viewed as a **non-renewable resource**.



Water stress (light blue) & Economic water scarcity (dark blue) around the world. Light green areas have no data. (© WWAP 2012)

#### Water scarcity around the world

Many parts of the world suffer from water stress, where the water supply in an area is less than the needs of the people living there. Large parts of the world, such as central Africa and parts of Latin America and Southern Asia, also suffer from economic water scarcity. This means that there is insufficient money or infrastructure to extract water and provide it to the population.

Poor access to safe water is rarely due to just a lack of rainfall. Drought may temporarily reduce the area's water resources, but long-term water issues are usually related to other factors. For example:

- The population may increase rapidly so more people need water
- There could be a lack of water resource management, infrastructure or exploration
- The water supplies could be polluted, for example by poor sewage treatment
- Climate change leads to dry areas becoming even drier (desertification)

Goal 6 of the United Nation's Sustainable Development Goals aims to ensure access to water and sanitation for all by tackling the above issues.

#### The world's largest aquifer

Groundwater aquifers can be truly vast. The world's largest aquifer is the Great Artesian Basin in Australia. It covers 1.7 million square km, equivalent to about a quarter of the entire country, or 7 times the area of the UK.



The Great Artesian Basin, Australia (©Tentotwo, Wikimedia Commons)

The Great Artesian Basin is also the deepest aquifer in the world. The sandstone layers holding the groundwater extend to depths of 3 km in places, but elsewhere they outcrop at the surface and water flows out at springs.

Crucially, this is the only source of freshwater for the majority of inland Australia. As a result, groundwater pollution can cause problems for the millions of people living in this waterstressed area. Recently, the hydraulic fracturing ('fracking') industry was accused of polluting and over-using groundwater in the Basin while exploiting coal seams for natural gas.

### FIND OUT MORE...

 Find out more about aguifers, groundwater flooding and where UK water supplies come from: www.geolsoc.org.uk/factsheets Read our factsheet on hard and soft water:

www.geolsoc.org.uk/waterhardness

# GROUNDWATER

The Geological Society serving science & profession

### BBG TERRIFIC SCIENTIFIC

This factsheet was written for teachers and a general audience. A factsheet for primary school students aged 9-11 is also available on the website:

### www.geolsoc.org.uk/factsheets

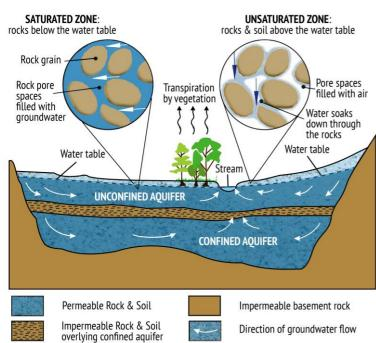


Maintaining a supply of drinking water to every tap in the United Kingdom is a huge challenge. Water hidden underground, or groundwater, is vital to this process in many regions of the UK, but can also cause flooding.

After rainwater falls it filters down beneath the surface through soil and into the rocks beneath. If these rocks contain pore spaces and fractures, they act like a sponge and water collects in them below the **water table** as groundwater. This water is in the **saturated zone**. From there it moves through the rocks (often very slowly) until it resurfaces as a spring or flows into rivers, lakes or the sea.

#### Cross section view of an aquifer

(Modified from diagrams © UK Groundwater Forum and USGS / Wikimedia Commons)



KEY:	
	Younger rocks (poor aquifers)
]	Carboniferous Chalk (good aquifer)
	Jurassic limestones (good aquifer)
	Permo-Triassic sandstones (good aquifer)
2	Older Devonian & Carboniferous limestone & sandstone (less important aquifers)
	Older Impermeable bedrock (poor aquifer)

**Image Left:** An artesian borehole. Groundwater flows naturally out of the aquifer below as it is under pressure (BGS © NERC)

Image right: Map of UK aquifers and rock type (modified from map © UK Groundwater Forum: www.groundwateruk.org)

#### Aquifers and UK water

Rocks containing groundwater that can be usefully extracted are called **aquifers**. A good aquifer needs cracks and gaps to store water (known as **porosity**), which must also be connected so water can pass through (known as **permeability**). Some rock types, such as **sandstone**, **limestone** and **chalk**, often have high porosity and high permeability so make good aquifers. Other rock types, such as **granite**, usually have low porosity and low permeability so make poor aquifers.

An aquifer is described as **confined** if it has an overlying **impermeable** rock layer through which water cannot pass, or **unconfined** if the layer above is permeable.

Groundwater is a vital source of drinking water in many parts of the UK and around the world. The locations of the main UK aquifers, shown in the map above, determine the source of drinking water. About 35% of all public water supplies in England and Wales come from groundwater.

- In areas with good aquifers, such as much of South East England, groundwater is the main public water supply.
- In other areas, the aquifers are smaller and used less. For example, around 7% of public water supply in Scotland and Northern Ireland comes from groundwater. These areas have plentiful surface water in rivers, lakes and reservoirs.

### DID YOU KNOW?

The average person in the UK uses about 3,400 litres of water every day (about 10 large fish tanks). Some of this is 'direct use' such as drinking or washing, but most is 'hidden use' in things like food production or manufacturing goods we use. Growing a single apple takes around 70 litres of water. Producing a glass of milk takes 200 litres!

# GROUNDWATER



BBB TERRIFIC SCIENTIFIC

www.geolsoc.org.uk/factsheets

#### Groundwater Flooding: why do areas away from rivers flood?

In very wet weather, rivers rise and overflow their banks, causing **surface flooding**. However, areas far from a river can also flood when the water table rises above the surface causing **groundwater flooding**. This most commonly occurs after heavy rain adds more water than usual to the aquifers, but can be made worse by changes in groundwater use. Water soaks into the ground slowly, so groundwater flooding can come as a surprise, some time after the rainfall that caused it. Surface floodwater drains away quickly but groundwater may take much longer.



Groundwater flooding in Oxfordshire (BGS © NERC 2007)

#### Types of groundwater flooding

· ·	
Clearwater flooding	Extended periods of wet weather cause the water table in an area to rise. When the water table in an unconfined aquifer rises above the surface, groundwater flooding occurs.
Flooding related to rising rivers	Small areas of sediments, often connected to rivers, can act as aquifers. After heavy rainfall, river levels rise and the connected groundwater rises to the surface quickly. This causes flooding away from the river.
Changes in groundwater	In parts of the UK the water table level depends on how much groundwater is used. When industrial activity decreases dramatically and less water is used, the water table can rise

use quickly. This flooding is therefore unrelated to recent rainfall.

#### Groundwater contamination

Groundwater is less easily contaminated than surface water. Natural contamination can occur but pollution is mostly caused by human activities. Some pollutants are harmful to living things (including humans) and cleaning up pollution can be extremely costly, both financially and in terms of energy use. The table below shows some of the types of groundwater pollution caused by human activities.

#### How do pollutants get into groundwater? Ef

#### Effects of pollution

Pesticides, fertilisers & agricultural waste	Chemicals added to farmland to kill pests or fertilise the soil, as well as animal waste, are washed into water courses and aquifers after rainfall.	Pesticides can cause serious problems including cancer. Fertilisers and animal waste in surface waters can trigger processes leading to low oxygen ( <b>eutrophication</b> ) which kills fish.
Landfill sites used to bury rubbish	Landfills must have impermeable liners. If these leak then liquid from rotting waste ( <b>leachate</b> ) can seep into groundwater.	Leachate can be acidic and may contain hydrocarbons, heavy metals, and other toxic substances harmful to humans.
Oil-based products	Underground storage tanks (such as those at petrol stations) may rupture and release their contents into groundwater.	Many oil-based chemicals can cause cancer in humans.







#### Groundwater around the world

Most of the liquid fresh water on Earth is groundwater (some fresh water is frozen in the polar ice caps). It can be a very convenient source of water because:

- Aquifers have enormous storage capacity – more than any man-made reservoir
- Groundwater is less easily contaminated than surface water, so is generally safer.
- It can be extracted close to areas of population with minimal infrastructure.

Many parts of the world rely on groundwater for their water supply, particularly areas without much surface water. In desert regions, storing water in surface reservoirs is not practical as they evaporate quickly. Many cities worldwide depend on groundwater. In 1998, **Mexico City** used 3.2 billion litres of groundwater a day, enough to fill six of the world's largest oil tankers!

Over-reliance on groundwater can be a problem when not enough is replaced by rainfall, leading to **groundwater drought**. Some countries are reducing their use of groundwater. One example is **Saudi Arabia** where about half of public water is supplied by removing salt from seawater (**desalination**).



FIND OUT MORE... Hard and soft water: <u>www.geolsoc.org.uk/factsheets</u>

Desalination Plant, United Arab Emirates © Ryan Lackey / Flickr

# MINERAL RESOURCES



serving science & profession

### www.geolsoc.org.uk/factsheets





Images (left to right): Giant gypsum crystals, Naica, Mexico © Alexander Van Driessche / Wikimedia Biotite mica in thin section under a microscope © Strekeisen / Wikimedia Kaolin ('china clay') quarry at Wheal Martyn, Cornwall © Martin Addison / Flickr

Why do we extract minerals? The answer is simple: if you can't grow it, you have to mine it! Some minerals are prized for their beauty as gemstones, but many others have more important hidden uses. Almost everything in the modern world uses minerals or their by-products in some way.

#### Rock, mineral or chemical element?

A mineral is a naturally occurring substance, with a particular chemical formula and crystal structure.

**Chemical elements** are atoms with specific properties. **Minerals** are made up of one or more different elements, and **rocks** are composed of one or more different minerals.

We can extract certain minerals from rocks and separate out chemical elements from them. In the United Kingdom, the average person benefits from the use of about **10 tonnes** of minerals and metals every year.

#### Minerals in your diet

The human body needs a number of **essential 'minerals'** to function, which must be taken in through our diets. Calcium, iodine and iron are needed in the largest quantities, with 16 others in smaller amounts:

#### Essential dietary 'minerals':

calcium	iodine		iron
beta-carotene	boron	chromium	cobalt
copper	magnesium	manganese	molybdenum
nickel	phosphorus	potassium	selenium
silicon	sodium chloride	sulphur	zinc

Most of these are actually chemical elements, apart from **beta-carotene** (an organic pigment found in plants) and **sodium chloride** or salt (the only mineral listed above). However, we call them 'minerals' because the body will only accept them combined with other elements in food or drink. For example, we cannot consume **sodium** metal by itself as it would react violently with water in the body, so it is consumed as sodium chloride (salt).

#### **Industrial and Construction Minerals**

Fuels and metal ores are not the only geological materials we extract for their commercial value. The others are known as Industrial and Construction Minerals. Hundreds of these are extracted for an enormous range of uses, some of which can be surprising:

- You thought paper was made entirely from wood? Not so - it contains a clay mineral, kaolin, as a 'filler' and to make it white.
- The world communicates through crystals! **Quartz** is commonly used in microphones and telephones as **piezoelectric crystals** that convert sound into electrical signals.



**Quartz** © Didier Descouens / Wikimedia



**Fluorite** © Carles Millan / Wikimedia



Wolframite © Alchemist-hp / Wikimedia

## DID YOU KNOW?

There are over **5,000** known minerals. Many of these are extremely rare and some occur in a single location on Earth.

The entire global supply of some of the rarest (such as 'hazenite' and 'fingerite') would fit into a thimble, less than 50 grams. By comparison, we may think of gold as rare, but humans mine about 3,000 tonnes of it every year.

# MINERAL RESOURCES



www.geolsoc.org.uk/factsheets

#### Minerals in 'green energy' technology

Renewable energy technology uses a variety of chemical elements sourced from minerals:

Technology		Some chemical elements used	Where do we get them?
'Solar'		• tellurium, selenium	By-products of copper mining
(Photovoltaic)		• indium, cadmium	By-products of zinc mining
panels		• gallium	A by-product of aluminium mining
Wind turbines		<ul> <li>neodymium (one of the rare earth elements*)</li> </ul>	Neodymium occurs most commonly in the minerals <b>monazite</b> and <b>bastnäsite</b> , with other rare earth elements*.
Steam turbines used in Geothermal Energy		<ul> <li>nickel</li> <li>titanium</li> <li>ruthenium</li> <li>rhenium</li> </ul>	We commonly mine for nickel and titanium. Rhenium and ruthenium are very rare and are by-products of copper and platinum mining.
Water turbines used in Hydroelectric Energy		<ul><li> chromium</li><li> nickel</li></ul>	Chromium is usually produced from the mineral <b>chromite.</b>
	A CONTRACT OF CONTRACT	• lithium	Lithium has two different sources:
Energy storage (batteries)			<ul> <li>Mining for the minerals spodumene &amp; lepidolite</li> <li>Extraction from brine pools by electrolysis (mostly in the Andes).</li> </ul>
Steam turbine image © Siemens Pressebild			*Rare earth elements are a group of metallic

chemical elements with similar properties.

/ Christian Kuhna / Wikimedia

#### Artisanal mining and conflicts

High value minerals are locally abundant in some developing countries, leading to small-scale subsistence mining, often using hand tools. While often illegal, this 'artisanal mining' makes a significant contribution to local economies, but has sometimes been used to fund armed conflicts. Civil wars in Sierra Leone, Liberia and Angola were heavily financed by 'blood diamonds'. The Democratic Republic of the Congo has been hardest-hit, with conflict minerals including **gold**, cassiterite (for tin), wolframite (for tungsten) and 'coltan' (for niobium and tantalum).



Image: Artisanal miners at a tantalum mine, Democratic Republic of the Congo © U.S. GÁO

#### What minerals do we produce in the UK?

Despite a long mining heritage, the UK currently has few metal mines. Important exceptions are the Hemerdon/ Drakelands Tungsten-Tin Mine in Devon and mining for precious metals near Omagh, Northern Ireland.

The UK mostly produces construction minerals including sand, gravel and crushed rock aggregates, as well as limestone, clay, slate and other minerals. These are relatively cheap to extract from quarries. They are mainly used domestically for building and construction, as well as for manufacturing processes in agriculture and the chemical industry.

Nevertheless, the UK does export some minerals, and is the world's third largest producer of the mineral kaolin or 'china clay'. This is extracted from two sites in Devon and Cornwall, and mostly used in the paper and ceramics industries. **Potash** is currently produced in North East England for use as crop fertilizer, with future plans to open one of the largest potash mines in the world in North Yorkshire.



Image: Boulby Potash Mine, North Yorkshire © Michael Jagger / geograph.org.uk

#### What is being done?

Some countries, such as the USA, have passed laws forcing companies to declare the origin of the minerals in their products. Voluntary schemes to increase accountability and traceability of minerals have also been introduced. Several charitable organisations campaign against the use of conflict minerals, including Amnesty International and FairPhone, which produces a 'responsibly sourced' smartphone. Organisations such as the **Alliance for Responsible Mining** work to improve the safety and welfare of miners, strengthen environmental protection and eliminate child labour.

# VOLCANOES www.geolsoc.org.uk/volcanoes





rrving science, profession & society



Image left: degassing of Colima, Mexico. Tom Hodgkinson Image center: eruption of Sarychev, Russia Image right: Etna, Italy. Alastair Hodgetts

A volcano is a rupture in the Earth's crust which allows magma and gas to escape from beneath the surface. When magma reaches the surface of the Earth, it is called lava. Over many eruptions, the layers of volcanic materials, like lava, ash and pumice, build up, forming a volcano.

#### How do volcanoes form?

Volcanoes can form in a number of different ways but in all cases, they form where there is partially molten rock, **magma**, below the surface of the Earth. This magma then either rises through natural cracks in the crust or gets stuck underground where the pressure rises until it erupts explosively.

At **convergent plate boundaries**, plates move towards each other. The denser of the two plates then sinks under the other. Inside the Earth, the denser plate becomes incredibly hot and loses of all its water. The water enters the mantle, lowering the melting temperature of the mantle rocks. This allows the rocks to melt, producing magma.

At **divergent plate boundaries**, plates move away from each other. As they move apart, a crack is created and pressure is lowered. This decrease in pressure lowers the melting temperature of mantle rocks. This newly molten magma is then erupted at the surface, most

commonly under the sea.

In the middle of plates, we can sometimes find volcanoes, like Kilauea in Hawaii. These volcanic areas are called **hot spots** and are fed by **plumes** of hot, partially molten rock that rises from the mantle.



Fissure eruption of mantle plume material at the Hawaiian hot spot.

#### **Types of eruption**

How explosive an eruption is depends on two main factors: how much **silica**  $(SiO_2)$  and how many bubbles of **gas** there is in the magma. Silica increases the **viscosity** of magma (makes it less runny) which traps bubbles of gas in the magma, increasing pressure and therefore leading to a more explosive eruption.

#### Effusive

Effusive eruptions occur when magma has low silica content and therefore low viscosity. They usually cause few hazards the gas emissions from larger eruptions can affect climate. Effusive eruptions form **shield volcanoes**, which are typically large, round, low lying structures. Effusive volcanoes do not produce ash so the volcano is just made of lava. These eruptions take place at divergent plate boundaries and in the middle of plates.

#### Explosive

Volcanoes with high silica and gas content are explosive. They are very hazardous, producing **ash** (small fragments of broken rock), **pyroclastic density currents** (hot clouds of gas and rocks that flow down the sides of the volcano) and **lahars** (cement-like mixtures of water and hot ash). Explosive eruptions create **composite volcanoes**, built up of repeated layers of ash and lava over multiple eruptions. These eruptions take place at convergent plate boundaries.

# DID YOU KNOW?

The 1815 eruption of Tambora, Indonesia, was one of the largest in recorded history. One of the main products of the eruption was Sulphur dioxide (SO<sub>2</sub>), which acts as a short term global coolant. So many millions of tons of SO<sub>2</sub> were released during the eruption that global temperatures fell by 0.5 °C. This led to 1816 being known as the 'Year without Summer'.

# VOLCANOES www.geolsoc.org.uk/volcanoes

#### Explosivity

Volcanic eruptions are classified on a logarithmic scale called the Volcanic Explosivity Index (VEI), which is scaled from 0 to 8.

VEI	Volume of erupted material (km³)	Height of ash cloud (km)	Example
0	< 0.0001	< 0.1	Kilauea, Hawaii (ongoing since 1975)
1	> 0.0001	0.1 - 1	Nyiragongo, Democratic Republic of Congo (2002)
2	> 0.001	1 - 5	Stromboli, Italy (ongoing since Roman times)
3	> 0.01	3 - 15	Nevado del Ruiz, Colombia (1985)
4	> 0.1	> 10	Eyjafjallajökull, Iceland (2010)
5	> 1	> 10	Mount St Helens, USA (1980)
6	> 10	> 20	Pinatubo, Indonesia (1991)
7	> 100	> 20	Tambora, Indonesia (1815)
8	> 1000	> 20	Yellowstone, USA (630,000 years ago)

#### Can we predict an eruption?

An eruption is caused by the movement of magma underground. All methods of prediction, therefore, are designed to detect magma movement.

Rising magma can cause **ground deformation**, where parts of the volcano bulge or recede. **Global Positioning Systems** and **tilt meters**, which measure the angle of slope on a volcano's flank, can both pick up changes in ground level.

Movements underground can cause minor **earthquakes** as space is made to accommodate new material. Earthquakes are measured using **seismometers**; an increase in the frequency of quakes may mean that an eruption is imminent!

All magma contains gas. When magma rises, the pressure on it decreases, allowing more gas to escape. By measuring changing gas emissions at volcanic vents, volcanologists can tell when magma has risen.



A common cosmetic tool, pumice stone comes from the top of volcanoes; the holes are empty gas bubbles.

#### Volcanoes and people

Around the world, many millions of people live on or near volcanoes. Many do so because they have no choice, and the hazard posed by a dormant volcano is negligible, until it reawakens. Although prediction has improved greatly in recent years, volcanoes can still erupt with little to no warning. When a volcano starts to ramp up to an eruption, evacuation may be the only way to save the lives of those in harm's way; but evacuation may disrupt communities, damage livelihoods and cause misery to those affected.



A volcanologist measures gas release from an effusive volcanic eruption

There are some reasons why people might choose to live near volcanoes: volcanic materials such as ash are full of nutrients and, once broken down, they can act as a natural fertilizer (the land around Naples is intensively cultivated because of the rich soils produced by Mount Vesuvius); lava is also a good building material; the heat produced by volcanoes can be used to produce geothermal energy and the beauty of volcanic landscapes can create a great deal of wealth through tourism.



Lava the molten rock that flows from volcanoes isn't a particularly dangerous hazard. Generally speaking, even low viscosity, basaltic magma will only travel at 1 km/h on a gentle slope.

Geological Society

**Ash:** fragments of broken lava are thrown high into the air and can travel around the globe. Ash particles are toxic and sharp; breathing in ash can kill animals and humans. When mixed with water, ash becomes very heavy and collapses roofs.

**Pyroclastic Density Currents**: dense clouds of hot gas and rock that can reach 900°C and travel at 700 km/h on steep slopes. They are a major hazard that poses serious risk to people.

**Lahars:** when ash mixes with water, it creates a cement-like slurry that flows downhill. Lahars can be up to 70°C and can be activated by heavy rainfall months after an eruption. They can ruin fertile land and destroy villages.

**Earthquakes:** as magma rises through the Earth's surface, it can cause the ground to deform. This movement can cause earthquakes and, if underwater, **tsunamis**.

**Gas:** volcanoes produce large quantities of gas, such as SO<sub>2</sub> and CO<sub>2</sub>, which can cause suffocation.



Mount Fuji, Japan. A famously stunning volcano, it attracts 300,000 climbers every summer.



# EARTHQUAKE PROOFING ACTIVITY SHEET

The

Geological Society

Engineering buildings to withstand earthquakes is extremely important in earthquake-prone areas. Before doing this activity you should research how buildings in MEDC and LEDC countries can be designed and retrofitted to be resistant to earthquakes.

### TASK 1: BUILDING DESIGN PLAN

You are part of a construction company that has been given the task of designing an earthquake resistant skyscraper. Work with a partner to fill in your design plan below.

Company Name:	Building name:	
		Location: (Your building must be built in an <u>MEDC</u> where the risk of earthquakes is high!)
Building features - Lower How will the <u>lower section</u> of your building be designed to resist collapse in an earthquake?	Building features - Middle How will the <u>middle section</u> of your building be designed to resist collapse in an earthquake?	Building features - Top How will the <u>top section</u> of your building be designed to resist collapse in an earthquake?
Earthquake procedures What information would people be given so that they knew what to do in an earthquake?	Other design features to increase earthquake resistance	<ul> <li>THINGS TO THINK ABOUT:</li> <li>Your building will be built in an MEDC country - how will this affect your materials and budget?</li> <li>Could you incorporate cross bracing, counter weights or shock absorbers?</li> <li>What is the geology and landscape like? Will this affect your building?</li> <li>How would people evacuate safely</li> <li>How would communications, gas and water pipes be protected?</li> </ul>

#### EARTHQUAKE PROOFING 2 0 1 The Geological ociety **ACTIVITY SHEET**

### TASK 2: BUILD AN EARTHQUAKE RESISTANT STRUCTURE

In groups design an earthquake resistant structure using classroom materials (card, paper straws, lollipop sticks, masking tape etc.). Your structure must be at least 30cm tall, have 3 floors and each floor must be able to support a 50g weight.

Use the space below to draw your structure design and to make any notes on how you will construct your earthquake resistant structure

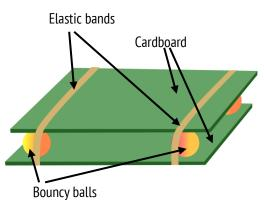
### YOU WILL NEED:

- Paper straws/lollipop sticks
- Card
- Masking tape
- 3x 50g weights (whatever you have handy!)
- Elastic bands x2
- Sheet of cardboard/thin wood x2
- Rubber bouncy balls x4

Using your design plans, build your earthquake resistant structure.

Make an earthquake shake table using two sheets of cardboard or thin wood (old ring binder covers work well), two elastic bands and four rubber bouncy balls as in the diagram opposite. Gently pulling and releasing the top board of the shake table will cause a movement that simulates the movement of the ground during the earthquake.

Test your structure by placing it on your shake table and simulating an earthquake. To survive the earthquake your structure must not collapse and the weights must stay in place for 30 seconds.



### **FXTRA TASK**

Look back at the building design plan you made in Task 1. How would you adapt this plan if your building was now going to be a school building built in an LEDC? Write your new plan on a separate piece of paper or in your exercise book.